Emergency Preparedness For Communities

You Can Make a Difference!

Katherine Altman, AF Emergency Management Officer 2020 Agriculture Service Board (ASB) Regional Meetings



Emergencies Can Come From a Number of Sources / Incidents...



















Be Prepared!

Individuals and Municipalities are the first two lines of responding to an incident...





Questions?

Katherine Altman

Alberta Agriculture and Forestry (AAF)

Katherine.altman@gov.ab.ca

Direct Line: (780) 644 - 3020



Alberta Emergency Management Agency (AEMA)





Municipal Responsibilities – Emergency Management

- Emergency Management Act (EMA)
 - Emergency Advisory Committee
 - Emergency Management Agency (ASB interaction)
 - Director of Emergency Management
 - State of Local Emergency (SOLE)
- Local Authority Emergency Management Regulation (LEMR)
 - Community Emergency Plan (CEP)
 - Emergency Management Training



Municipal Responsibilities – Emergency Management

- Where may Agricultural Services be a player
 - Pets/livestock epidemic/disease
 - In conjunction with provincial and federal resources
 - May not be lead but rather assisting/cooperating
 - Plan preparation in conjunction with Alberta Agriculture and Forestry an element of preparedness
 - Emergency Social Services
 - Requirement to provide adequate care as per EMA (19)
 - Care not only involves people but also pets/livestock
 - Need for livestock plan/Rancher/Farmer preparedness highlighted during southern Alberta fires 2017, Northern Alberta 2019

Alberta

AEMA Field Officers

- Primary point of municipal contact Director of Emergency Management
- Our primary roles
 - Review plans
 - Make recommendations to content in addition to EM related policy development
 - Liaise with province/provincial resources during major emergency events
 - Provide guidance during major emergency activations
 - Point of initial contact re Disaster Recovery Program/Municipal Wildfire Assistance Program

4

lassification: Protected Pining

AEMA Courses Delivered

- BEM, DEM
- MEO (updating)
- Scribe
- ESS (PESS moving to AEMA)
- ICS 100, 200, 300, 400
 - Position Specific Courses possible, but problematic (instructor availability)
- IAP/Planning P workshop
 - Will be turned into a 3 day Municipal ICP/ECC course



AEMA Observations for Rural Municipalities and Settlements

- Livestock plan should be part of CEP to include
 - Evac plan and evacuation considerations
 - Known solution to coordinate re-entry for water and feeding
- Involve Ag Services representation in ICP and/or ECC
- Ensure municipality/settlement personnel become involved in Regional AHIMT
 - AHIMT is the best and quickest way to gain advanced ICS knowledge and experience.

Questions?



Albertan











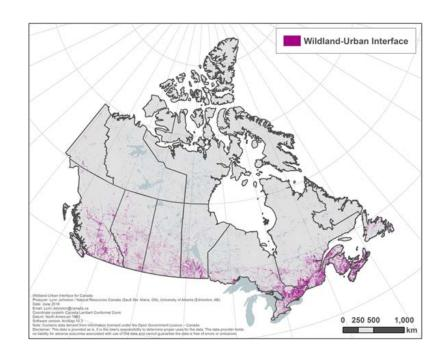






The Need

- An estimated 11 million Canadians currently living in areas of significant wildfire hazard
- Climate Change
- Forest Health
- Increasing Development





The Seven FireSmart Disciplines

1. Education



2. Emergency Planning



3. Vegetation Management



4. Legislation



5. Interagency Cooperation



6. Cross Training



7. Development















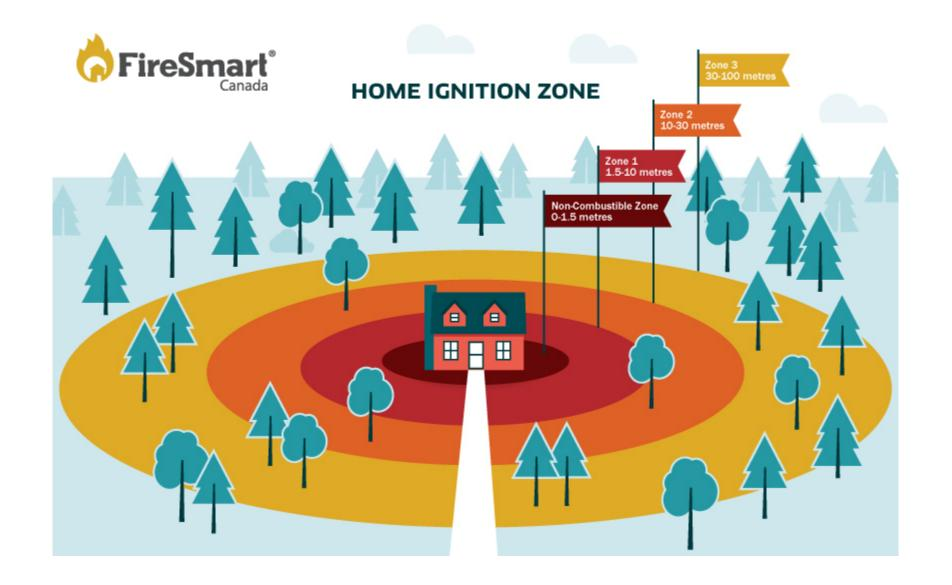






- Flat Top Complex Wildfire Review
- Review of the 2016 Horse River Wildfire
- Kenow Wildfire Review
- 2019 Spring Wildfire Review
- Emphasize a long-term vision for FireSmart within the province that includes community responsibility, multi-agency collaboration and an outcome-based approach to implementing FireSmart Projects. Ensure all seven disciplines of FireSmart are addressed.







SOLUTIONS WE'RE WORKING ON



(We're just getting started)





Reducing Home Ignitions

- 90% of homes with non-combustile roofs and 10 metres of clearance will sur najor
- catch fire in the backyards! catch fire in the backyards! catch fire in the catch fire in the
- The second of the second of the second of a wildfire to get in more catc.

 More than 9° need to get in more catc.

 More than 9° need to get in more catc.

 More than 9° need to get in more catc.

 More than 9° need to get in more catc.
- re lost due to poor design • 50% of erior wall assembly, complex roof (complex design)





FireSmart Home Assessment Tool

- ✓ Standardized messaging
- ✓ Train the trainer workshop
- ✓ Reduced assessment questions
- ✓ Easy to understand homeowner report
- ✓ Better analytics
- ✓ Allow municipalities and Indigenous communities to get in more people's backyards



FireSmart Alberta Website

- www.firesmartalberta.ca
- Built for Alberta communities
- Find resources
- Connect with other communities
- Share ideas
- Share challenges
- Building a community





Workflow and Templates













- - FireSmart committee work flow and terms of reference template
 - Land Use Bylaw workflow and template
 - Provincial FireSmart Strategic Plan
 - Cross Training recommended course list
 - Turn key courses and workshops
 - Determine research priorities
 - Webinars and virtual learning





www.firesmart101.com

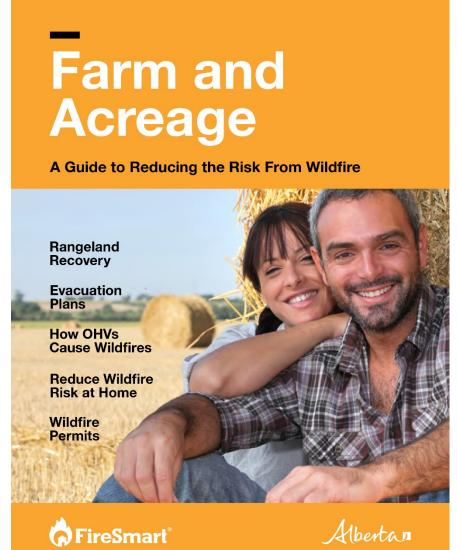


FireSmart Begins at Home Mobile App





Resources














Classification: Protected A Alberta

Thank you!

Working together we will create innovative solutions and we <u>can</u> live resiliently with wildfire!!





Thank you!

Questions?



Laura Stewart FireSmart Specialist Agriculture and Forestry (and FireSmart Alberta) 587-985-2095 laura.a.stewart@gov.ab.ca

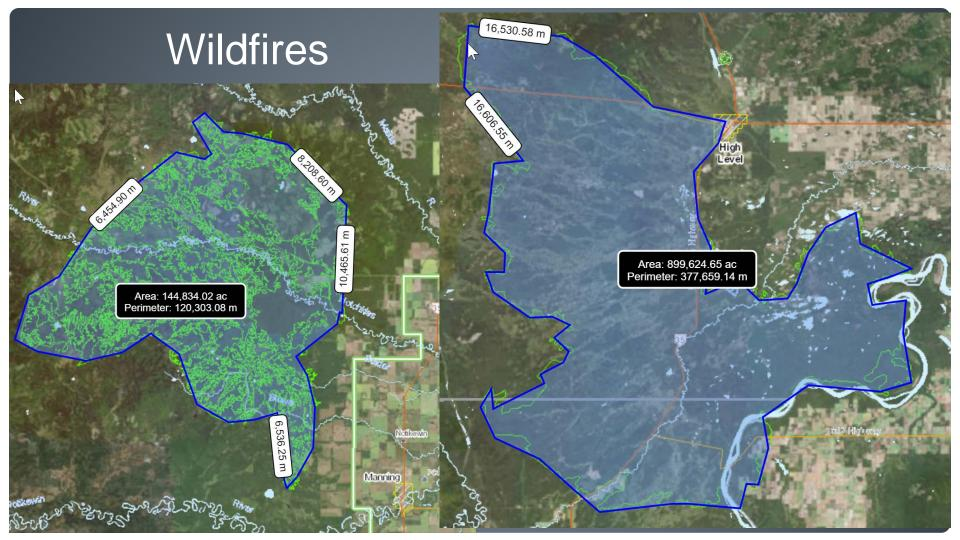




What can a Municipality do?

Brad Andres, Alberta Agriculture & Forestry Oct, 2020

Albertan



Not just Forest Fires

- High Wind
- Dry conditions
- Burning barrel, downed power line, old fire, etc.
- Result:
 - 26 sections (+) burned over
 - Over 350 head of cattle dead or needed to be euthanized



Observations from Wildfire Reviews

- Communications can always be improved
 - Notification of farmers (many key messages can be developed before event)
 - Sending updates to evacuee's once they are out
- Unclear Roles and Responsibilities
 - What is Forestry's role when wildfires reach agriculture lands?
 - What is the municipalities role in fighting the fire?
 - What is the municipalities role in supporting/assisting farmers with evacuating livestock?



Observations (continued)

Specific Ag issues:

- What do farmers do with livestock when the evacuation order comes?
- Once people are evacuated there often is no system for timely re-entry or even temporary re-entry to feed and water livestock.
- Who should producers talk to during these events to get answers, or support.
- Lack of knowledge in community's emergency teams for other local resources that are available (e.g. private equipment).

Emergency Planning and Response Components – Agriculture challenges

Risk is identified early

Risk/Hazard is Close Community Response options

During the Response

After Event/ Recovery

Notification by Community:

- Who?
- •- How?
- •- Message?

On-Farm Preparation:

- Animals moved
- Extra Feed and Water
- Key items pre-packed

On-Farm Preventative Action:

- Enhance fire quards
- Deploy sprinklers

Pre-emptive evacuation or movement:

- Animals out of high risk areas.
- Community Support?

Prepare to Shelter-in-Place:

- For those who are not evacuating/ animals left behind
- Establish communications with Municipality

Resources on Standby:

- Livestock transports
- Chutes
- Receiving locations

Public notification:

- What?
- Where to ao?
- Additional information

Prioritization of Response:

- People
- Property/Animals
- Environment

Support and/or Assistance:

- Farmers to evacuate or shelter -Verify that shelter plans are still valid

Verify shelter-inplace status

Temporary re-entry:

- To feed and water livestock

If necessary:


- Support additional livestock evacuations out of zone.

Damage assessments

Essential utilities/services in place

Post Event Assistance:

- Return transportation of evacuated animals
- Disposal of debris/carcasses
- Psychological support



Impact of Blindloss (CFB Suffield) Fire 2017

Image from CBC news webpage courtesy of affected farmer (Daryl Swenson)



Tools available


- Advance Planning template (previous slide)
- Template for "Re-entry in Evacuation Zone" procedure
- Mass Carcass Disposal Planning Guide
 - Assistance from AB Chief Provincial Veterinarian's office
- Livestock Response Trailer Program (AB Farm Animal Care)
 - Lakeland College Livestock Emergency Response Course.
- Premises Identification data to help with planning

Potential Solution for Temp Re-entry Plan

Forest Closure - Access Permit System

- Allow users to access the evacuated area for justified purposes and to track those same people during the event.
- Permits are required for any person traveling within the closure area.
 This includes government staff.
- Permits applied for in person, and picked up the next day. Ensures consistency of permitting process and verification of justification.
- Example of conditions for "Landowner Farmer"
 - Emergency access to specified site
 - Permit valid from 0600-1300hrs on day of issue
 - Must use most direct route in/out of evacuation zone
 - No overnight stay permitted

Sample Permit



AUTHORIZED VEHICLE PERMIT

This certifies that the following person(s) and vehicle(s) have approval to drive within the specified area as described.

XXxxxxx COUNTY PERMIT NUMBER

2019-01-04-0129

ZONE OR AREA TO BE ACCESSED

PERMIT TYPE

Evacuation Zone 1

Farmer-Resident

West of River

DESTINATION

Residence and Farm at NW 22-36-10-W4

VALID FROM:

VALID TO:

Wednesday, January 5, 2019 - 08:00

Wednesday, January 5, 2019 - 19:00

ISSUED TO: Brad Andres

ISSUED TO COMPANY: Landowner

PHONE: 780-638-3204

E-MAIL ADDRESS: brad.andres@gov.ab.ca

MAILING ADDRESS: Box 53, Fawcett, AB, T0G 0Y0

VEHICLE DESCRIPTION: Grey Ford Ranger, License plate TAZ 621

RESTRICTIONS: Daytime access only

Access in/out via checkpoint at intersection of Hwy

44 and Secondary Hwy 663.

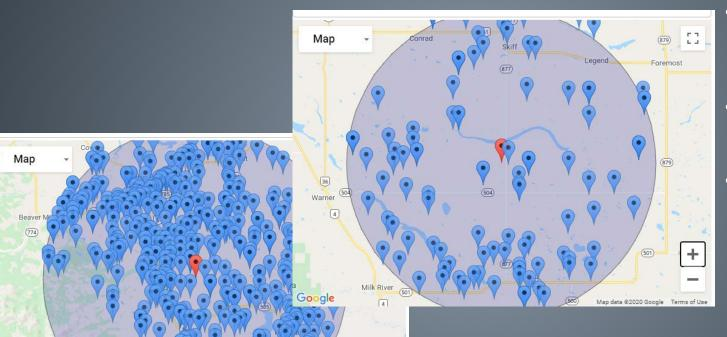
ISSUED BY:

THIS PERMIT MUST BE VISIBLE AND AVAILABLE AT ALL TIMES

Carcass Disposal - General

- Disposal of Dead Animals Regulation
 - Animals in care and control of owner may be buried on farmers own land if:
 - Total weight is less than 2500 kg/5000 lbs
 - Animals were not diseased
 - · Set backs (as listed) are followed
 - Bottom of pit is at least one metre above the water table (reduce environment/water contamination risk).
 - IF weight of animals is greater than 2500 kg/5000 lbs then approval from Chief Provincial Veterinarian is required.
- What are options in your community for a large herd?

Sample of Farms in Southern Alberta



Map data @2020 Google Terms of Use

Google

- Used to identify at risk animal locations by species
- Up to date contact information
- Telephone and email notification of animal disease problems in your vicinity and other emergency contacts.
- Has been used to confirm re-entry access

Summary

Disaster and emergency response is lead by the community.

- These kind of events are happening more often.
- Your producers need clarity on what the community will or will not be doing So they can be ready.

 Planning for regional exercises/discussions around livestock issues in Feb-Mar 2021



Questions

Brad Andres
AB Agriculture and Forestry

Brad.Andres@gov.ab.ca

780-638-3204

How to Reach Us....

Alberta Agriculture and Forestry - Emergency Management Section

Brad Andres Office: (780) 638 - 3204 <u>Brad.andres@gov.ab.ca</u>

Katherine Altman Office: (780) 644 - 3020 <u>Katherine.altman@gov.ab.ca</u>

Alberta Agriculture and Forestry – FireSmart Program

Laura Stewart Mobile: (587) 985 - 2095 Laura.c.stewart@gov.ab.ca

Alberta Emergency Management Agency (AEMA)

Provincial Duty Office (24-7 Hrs): 1-866-618-2363 ma.poc@gov.ab.ca

AEMA Alberta Field Officer map with contact information for all regions was provided in presentation package to share with attendees.

AEMA Regions & Field Officer Contacts Tthe Jere Ghaili Indian Reserve No. 196B Cornwall Lake No. 224 No. 196E Peace Point No. No. No. 221 220 Allison Bay No. Dog 219 Head No. 218 Chipew I.D. No. Mackenzie 24 Wood County Buffalo High Level Child Lake No. Boyer Rucha River 164A No. 164 Ft. Vermilion No. 173B **Director Field Operations Northeast** Chipewyar No. 201F Tall Cree No. 173A Stephen (Steve) Carr Chipewyar No. 201G Tall Cree No. 173 stephen.carr@gov.ab.ca County O: 780-644-4407 of Northern Regional C: 780-446-1689 Municipality Lights of Wood Buffalo **Manager Field Operations Bob Ford** bob.ford@gov.ab.ca Northwest O: 780-643-9026 C: 780-717-5381 Northern Clear Hills Fort McMurray Sunrise County County M.D. of **NORTHWEST** Opportunity No. 17 **Brice Daly** brice.daly@gov.ab.ca O: 780-538-5295 M.D. of Fairview C: 780-876-2930 M.D. of No. 136 Fair Saddle Hills Wabasca No. 166A Cowper La No. 194 Peace No. 135 County Ken Hawrylenko Birch Hills ken.hawrylenko@gov.ab.ca M.D. of Spirit County Kapawe'no First Nation No. 231 M.D. of Lesser (Grouard 231) Slave River No. 124 River No. 133 M.D. of 150D (Pakashan 150D) Lac C: 780-292-1155 Smoky River se Lakes No. County of 152B Grande Prairie No. 1 Beaverlodge Wembley La Biche Drift Pile No. 130 County Grande Sturgeon Lake No. 154A **NORTHEAST** I.D. No. 349 Big Lakes Craig Sallows County Lac La craig.sallows@gov.ab.ca Athabasca Lac La Biche 1 County M.D. of O: 403-340-5102 Greenview SwanHills C: 587-982-5247 M.D. of No. 16 Thorhild Bonnyville Cold Lal Ian Fox Woodlands County No. 87 Westlock County ian.fox@gov.ab.ca County Smoky Lake O: N/A County Smoky Lake C: 780-646-0180 Lamont County Yellowhead I.D. No. **NORTH CENTRAL** Two Hills County of Two 25 Willmore County Fort Saskatch County of St. Albert I.D. Hills No. 21 John Swist Wilderness Vermilion Spruce Grove Sherwood john.swist@gov.ab.ca County of River Elk Isla Edmonton Minburn O: 780-638-1057 Devon Beaumont I.D. No. Lloydn **North Central** No. 27 Leduc Calmar Leduc C: 780-289-3874 2 Jasper **Beaver County** Drayton Valley Brazeau County **East Central** Mark Pickford Municipality mark.pickford@gov.ab.ca M.D. of Camrose Wainwright of Jasper Alexis Cardinal River No. 234 County O: 780-638-4102 Ponoka No. 61 Flagstaff Hardisty County C: 780-999-3812 Rimbey County M.D. Bentley Lacombe of Provost Provost Big Hom No. 144A Clearwater No. 52 Lake Red **EAST CENTRAL** County of County County of John Lamb Penilold Red Deer Stettler john.lamb@gov.ab.ca County Special Central No. 6 O: N/A Areas 4 C: 587-322-6481 Olds Starland Mountain Three Hills View County Kneehill I.D. No. M.D. of County **CENTRAL** No. 8 Stoney No. Stoney 142B Special Rocky View County Airdrie Areas 3 Brian Boutin Areas 2 M.D. of brian.boutin@gov.ab.ca Wheatland Acadia South Central O: 403-754-6310 County No. 34 C: 403-506-7450 Foothills County Okotoks ck Diamond Kananaskis **SOUTH CENTRAL** Black D∳an Furner Valley I.D. Vulcan County High R Rob Morton Eden County rob.morton@gov.ab.ca of Newell Cypress O: N/A County C: 403-826-5615 Medicine Hat M.D. of Claresholm Ranchland Lethbridge County M.D. of Randy Tiller No. 66 Taber randy.tiller@gov.ab.ca O: 403-297-6470 South Lethbridge Municipality of C: 403-815-9665 County of Crowsnest Pass Forty Mile County of No. 8 Warner No. 5 County SOUTH I.D. No. Garry Dzioba 4 Waterton N garry.dzioba@gov.ab.ca O: 403-381-5222 C: 587-594-4211 Alberta Emergency Management Agency AEMA_Regions_contacts_20200918 Updated: 2020-09-18